

World's Smartest Space Data

Finnish Space Industry Days 4.4.-5.4.2019

joni.norppa@terramonitor.com


Presentation

False Color NIR, R, G True Color

Vegetation heatmap Based on NDVI

What we do?

- We are a Space Data company
- Terramonitor is a global mapping and analyzing platform
- Terramonitor includes constantly updating 100 million images
- We create Space Data from satellite, remote sensing and multi-data sources





Reshape your view on the world



Farmers need information about crops vitality



Lumberjacks need to know how many trees are in the forest



Firefighters need to know where the wildfires are



Everyone needs to know how our environment is changing

"Geographical information is outdated and satellite data is hard to access"

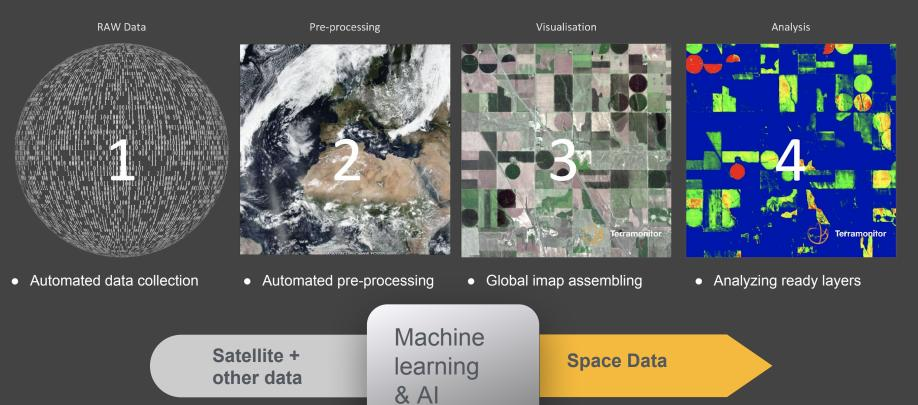
"Our mission is to enable access to Space Data for all businesses"



joni.norppa@terramonitor.com

Dataflow from Space to your screen

Terramonitor

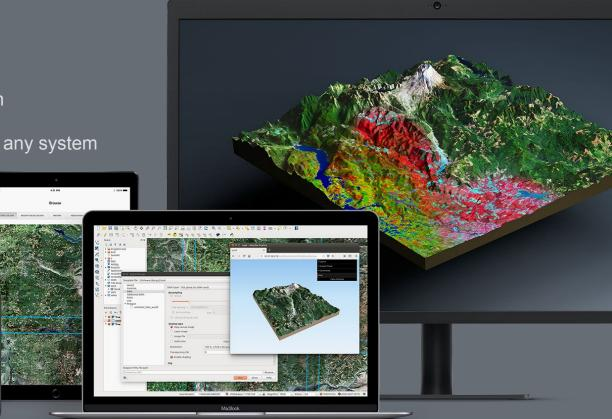


joni.norppa@terramonitor.com

Space Data is complex but we make it easy

Dataflow from space to your screen

Smart data with easy integration to any system







Urbanisation,

Insurance

oni.norppa@terramonitor.com

We know what we're doing, give us some Space.

Joni Norppa, CEO, Terramonitor +358 50 360 8096 joni.norppa@terramonitor.com

